### **FEMA National Watch Center**

# Daily Operations Briefing

Wednesday, July 10, 2024 8:30 a.m. ET



# **National Current Ops / Monitoring**

### New Significant Incidents / Ongoing Ops

Post-Tropical Cyclone Beryl – Texas

#### **Hazard Monitoring**

- Severe Thunderstorms Great Lakes to the Northeast
- Heavy Rain/Flash Flooding Great Lakes to the Northeast
- Tropical Activity:
  - Atlantic:
    - Post-Tropical Cyclone Beryl
    - Disturbance 1: Low (10%)

### **Disaster Declaration Activity**

- FMAG Approved Arizona
- One amendment issued

### **Event Monitoring**

NATO Summit – Washington D.C.



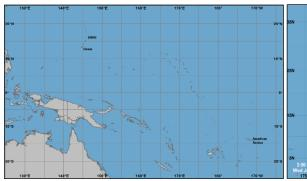
## **Tropical Outlook**

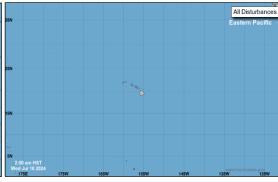
**Western Pacific** 

**Central Pacific** 

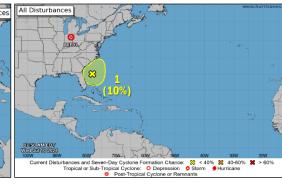
**Eastern Pacific** 

**Atlantic** 









- No areas of concern for Guam, the Commonwealth of the Northern Mariana Islands or American Samoa
- No tropical cyclones expected during the next 7 days
- No tropical cyclones expected during the next 7 days

Post-Tropical Cyclone Beryl: (Advisory #47 as of 5:00 a.m. ET)

- Located 100 miles NE of Indianapolis, IN
- Moving NE at 20 mph

Maximum sustained winds 30 mph

#### Disturbance1: (as of 8:00 a.m. ET)

- A broad trough of low pressure located off the southeastern U.S. coast
- Environmental conditions appear only marginally favorable for some additional development over the next couple of days
- 48 hour: Low (10%); 7-day: Low (10%)

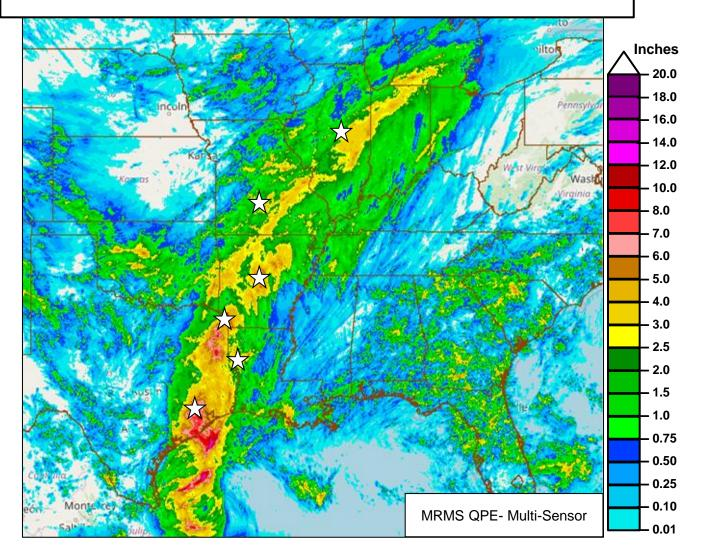


# NWS Weather Prediction Center

Updated 6:00 am EDT, Wednesday, July 10, 2024 - Beryl Latest Rainfall Forecasts and Information



#### Observed Rainfall - Valid 3 AM CDT 7/7 to 3 AM CDT 7/10



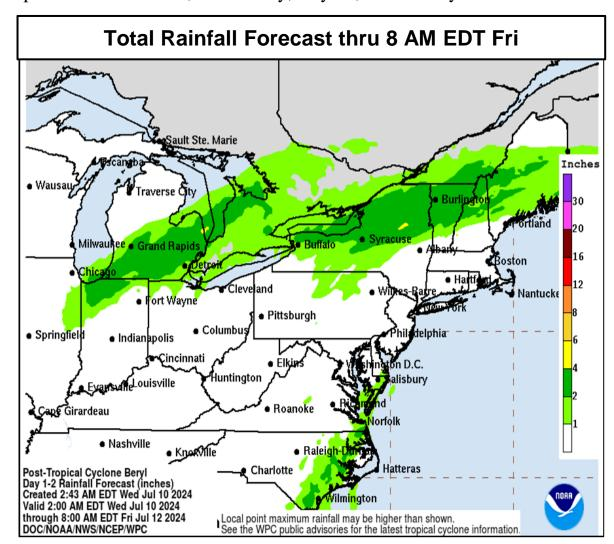
### **Rainfall Reports (Preliminary)**

_	Texas								
2.	2.7 NNE Hilshire Village, TX 16.88"								
	3.5 WSW Houston, TX	13.55"							
_	Arkansas								
	5.3 SSW Texarkana, AR	7.40"							
	5.5 WNW Little Rock, AR	5.68"							
_	Louisiana								
	7.8 NNW Converse, LA	3.71"							
_	Missouri								
	2.7 SW Strafford, MO	5.11"							
_	Illinois								
	2 ENE Lincoln, IL	3.18"							

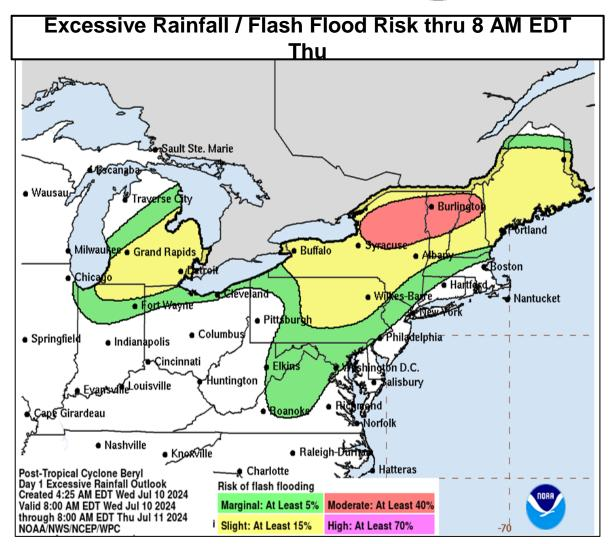
# NWS Weather Prediction Center

**FEMA** 

Updated 6:00 am EDT, Wednesday, July 10, 2024 - Beryl Latest Rainfall Forecasts and Information



 Heavy rainfall of 2-4 inches, with locally higher amounts, is expected across portions of the southern Great Lakes, central/northern NY, and northern New England today / tonight



- MODERATE RISK includes ~1.4 million people in NY, VT, NH
- Areas of flash flooding, some locally considerable, from southeast MI into central/northern NY and northern New England

### **Post-Tropical Cyclone Beryl – Texas**

















Situation: Post-Tropical Cyclone Beryl continues to weaken as it moves northeast.

Lifelines: (RVI SLB as of 7:48 p.m. ET, Jul 9)

Food, Hydration Shelter:

11 (+5) shelters / 518 (+449) occupants

Health and Medical: Medical facilities and operations within the impacted area are improving as power is restored and damage assessments and repairs are completed

- 0 (-2) hospitals closed
- 0 (-3) psychiatric hospitals closed
- 16 hospitals on generator power
- 8 confirmed fatalities reported (RVI SPOTREP, as of 10:59 p.m. ET Jul 8)

#### Water Systems:

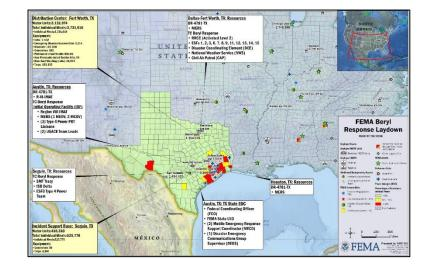
- Precautionary boil water notices for 52 drinking systems
  Energy: Power assessments and restoration efforts are ongoing, and outages continue to trend down
- Total of 1.7M / 13% customers without power statewide (Eagle-I as of 8:30 a.m. ET)

#### Communications:

 71% cellular sites are operational within Disaster Information Reporting System

Transportation: All transportation nodes and services have stabilized

- Ports Open: Victoria
- Ports Open with Restrictions: Houston, Galveston, Freeport, and Texas City
- I-45 in north Houston remains closed



#### State / Local Response:

- TX EOC at Partial Activation (Post-Tropical Cyclone Beryl)
  - Gov declared severe weather disaster for 121 counties
  - Alabama-Coushatta Tribe in Polk County, TX declared State of Emergency

#### FEMA / Federal Response:

#### Region VI:

- RWC is Monitoring (24/7); RRCC is at Level II with select ESFs (1-3 & 6-15)
- IMAT-2 deployed to Austin, TX for DR-4781-TX

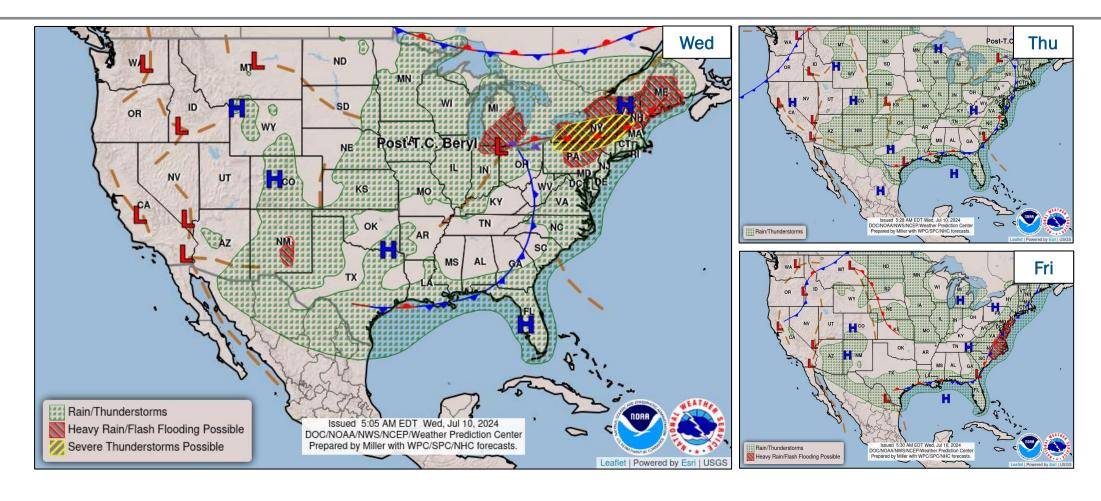
HQ: NWC at Enhanced (NATO Summit); NRCC at Level III (day-shift only)

- Region VIII IMAT deployed to Austin, TX
- SMT Tracy and ISB Delta teams deployed to Randolph AFB, Seguin, TX
- US&R: All resources demobilized

FEMA NWC will continue to monitor in coordination with FEMA Regions V, VI, and VII with continued reporting twice daily in the FEMA National Situation Report (5:00 p.m. ET / 3:00 a.m. ET) and the FEMA Daily Operations Briefing (8:30 a.m. ET).

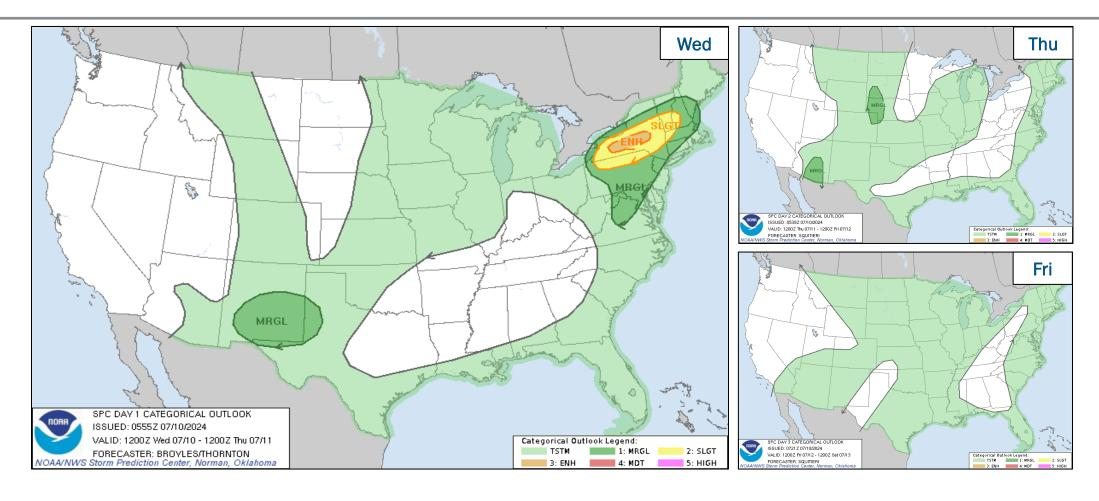


### **National Weather Forecast**



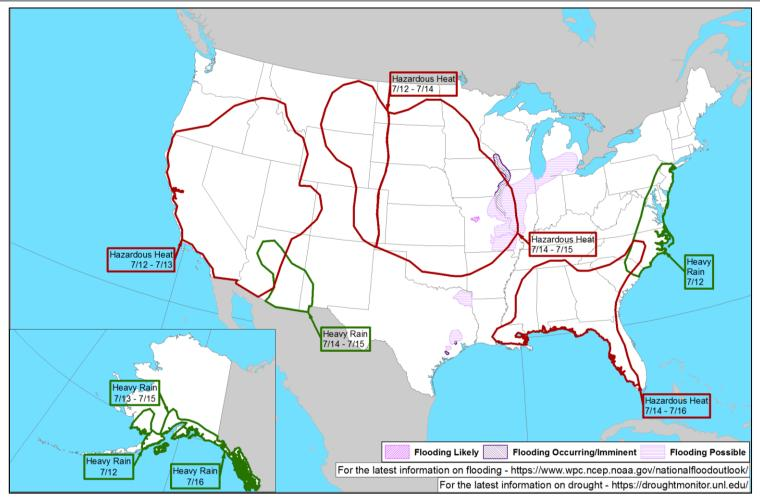


### **Severe Weather Outlook**





### Hazards Outlook – Jul 12-16





# National Fire Activity (as of July 10)

### **National Preparedness Level**

PL<sub>3</sub>

Initial Attack Activity (24-hour period)	Light (122 fires)
New large fires:	4
Large fires contained:	2
Uncontained large fires:	28
Cumulative Acres Burned	543,211
Total Responders (2024 Fire Season)	12,776
Type 1 IMTs deployed	2
Complex IMTs deployed	11



Preparedness Levels Legend						
PL1	Minimal fire activity; many resources available					
PL 2	Large wildland fires burning throughout country; resources mobilized from other areas					
PL3	Wildfire activity ongoing throughout 25% of county; National Interagency Coordination Center (NICC) sets priorities, allocates resources, and mobilizes assets at national level					
PL 4	High levels of fire activity and areas are competing for firefighting resources; 60% of the nations wildland firefighting resources committed					
PL5	Extremely high levels of fire activity; 80% of nations firefighting resources committed					

### **Shake Fire - Arizona**

Fire Name	ENAAC #	Acres	Percent	Evenuations	Struct	tures (Homes / 0	Other)	Fatalities /
(County, ST)	FMAG #	Burned	Contained	Evacuations	Threatened	Damaged	Destroyed	Injuries
Shake Fire	5505-FM-A/	450	00/	M: 450	H: 900	H: 0	H: 0	0.70
(Pinal, AZ)		0%	V: 450	0: 0	0: 0	0: 0	0/0	

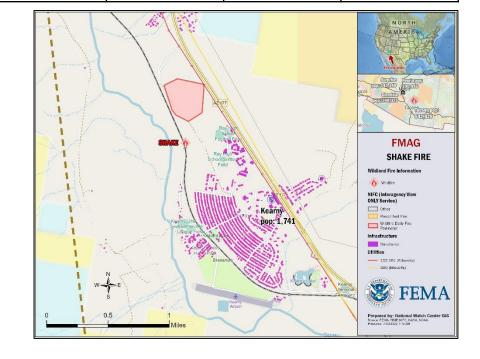
<u>Situation:</u> The Regional Administrator for FEMA Region IX approved a Fire Management Assistance Grant (FMAG) for the Shake Fire on July 9, 2024. The fire started on July 9 near Kearny, AZ (pop. 2000), has burned more than 150 acres of State and Private lands, and is 0% contained.

#### State / Local Response:

AZ EOC is at Partial Activation (Fire Weather)

#### **FEMA/Federal Response:**

- FEMA Region IX RWC is Monitoring; RRCC is Rostered
- FEMA NWC is Monitoring





# Wildfire Summary

Fire Name	FMAG #	Acres	Percent Contained	Combined	Combined S	Fatalities /		
(County, ST)	FIVIAG #	Burned		Evacuations	Threatened	Damaged	Destroyed	Injuries
Silver King Fire (Piute, UT)	1 5504-FM-III I	11,289	201	M: 45	H: 90 (+10)	H: 0	Н: О	0 (4 (14)
		0%	V: 0	0: 25 (+5)	0: 0	0: 1	0/1(+1)	

(Evacuations: M = Mandatory / V = Voluntary; Structures: H = Homes and Mixed Commercial/Residential / O = Non-residential Commercial/Other Minor Structures)



### **FEMA Common Operating Picture**

Joint Field **Virtual Joint** 

Field Offices

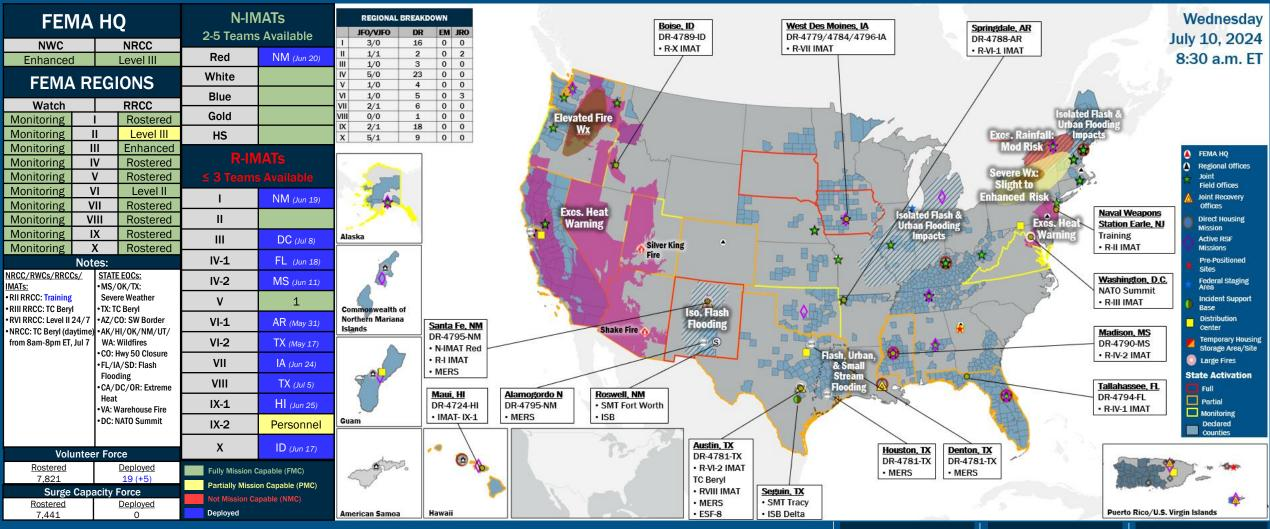
Major **Disasters** 

**Emergency Declaration**  Direct Housing RSF-Supported

Missions

**Disasters** 

**Joint Recovery** Offices



Offices

### **IM Workforce**

13,499 (+1) Assigned 5.013 (-26) Unavailable 6,400 (+14) Deployed

15% / 2,086 (+13) Available

### **IM Cadre Availability**

**18 Cadres ≤ 25% Availability** 

Alternative Dispute Resolution: 20% (7/35); Civil Rights: 23% (36/158); Disability Integration: 4% (2/47); Disaster Survivor Assistance: 25% (292/1,170); External Affairs: 16% (81/513); Environmental Planning and Historic Preservation: 10% (79/773); Field Leadership: 12% (17/143); Financial Management: 24% (54/221); Hazard Mitigation: 12% (154/1,257); Human Resources: 8% (14/172); Individual Assistance: 7% (182/2,517); Information Technology: 15% (99/646); Logistics: 12% (188/1,552); Operations: 7% (25/335); Public Assistance 15% (336/2,184); Planning: 3% (14/454); Safety: 5% (4/83); Security: 9% (13/138)

### **MERS**

36 Assigned 0 Unavailable

3 (-3) Deployed

33 (+3) Available

### **US&R**

28 Assigned 2 Unavailable

2 Deployed

24 Available

49 Assigned 3 Unavailable 36 (25 FCOR) Deployed

10 Available

# **Joint Preliminary Damage Assessments**

	State /		IA	Number o	O	
Region	Location	Incident	PA	Requested	Complete	Start – End
	VT	Severe Storms and Flooding	IA	0	0	N/A
1	I VT	Jun 23	PA	2	0	7/8 – TBD
V	MN	Flooding Jun 16	IA	42	0	7/9 – TBD
V	IVIIN		PA	0	0	N/A
	NE NE	Severe Storms	IA	0	0	N/A
\ \v/II	INE	May 20-Jun 3	PA	18	7	6/24 - TBD
VII	140	Severe Storms and Flooding May 18-19	IA	0	0	N/A
	KS		PA	11	0	7/2 – TBD



# **Declaration Requests in Process – 11**

State / Tribe / Territory - Incident Description	Туре	IA	PA	НМ	Requested
OH - Train Derailment	DR	Х	Х	Х	Jul 3, 2023
AK – Structure Fire (South Tongass)	DR		Х	Х	May 30
MI – Severe Storm and Tornadoes	DR	Х		Х	Jun 6
PR – Severe Storms, Flooding, Landslides, and Mudslides	DR	Х	Х	Х	Jun 7
NH – Severe Winter Storm and Flooding	DR		Х	Х	Jun 10
Chickasaw Nation - Severe Storms	DR		Х	Х	Jun 11
MO – Severe Storms, Straight-line Winds, Tornadoes, and Flooding	DR	Х	Х	Х	Jun 12
KY – Severe Storms, Straight-line Winds, Tornadoes, Landslides, and Mudslides	DR	Х	Х	Х	Jun 14
KS – Severe Storms, Straight-line Winds, Tornadoes, and Flooding	DR		Х	Х	Jun 24
IA - Severe Winter Storms and Snowstorms (Appeal)	DR		Х	Х	Jun 24
MT/*RBIR/**FBIC - Severe Winter Storm and Flooding	DR	_	Х	Х	Jun 28

<sup>\*</sup>Rocky Boy's Indian Reservation



<sup>\*\*</sup>Fort Belknap Indian Community

### **Declaration Amendments**

Declaration	Number	Issued	Action
FEMA-4796-DR-IA	2	Jul 9	Adds one county for Individual Assistance





Helping people before, during, and after disasters.



Scan to subscribe to this briefing.